KINGSCLERE'S PAST POSTCARDS


1938 - 1969 Frith's (copyright expired) George Street. Swan Street

94 images improved and colourised by Chris Watkins 2021 - thanks to Gareth Martin

KGCL38



KGCL1 St Mary's Church and memorial c1938



KGCL2 St Mary's Church from SE a peep through trees c1938



KGCL3 22 George St Pearce's stores 1938




KGCL4 Swan Street 1938 inc Swan Hotel



KGCL5 Falcon Corner, 1938



KGCL6 The Downs 1938



KGCL7 St. Mary's Church interior c1938



KGCL8 Marsh Pond c.1938



View from Burghclere Road KGCL9



KGCL10 View from Ecchinswell Road



KGCL11 The Downs c1938



KGCL14 Swan Street 1950 inc Albert Hall



KGCL17 Market Place c1950



KGCL18 Upper George Street c1950



KGCL19 George & Horn


c1950



KGCL22 Knowl Hill 1950



KGCL23 Newbury Road



KGCL25 Market Square



KGCL26 Market Square c1955



KGCL27 Queen Victoria's lamp & Chance's Store & George Street c1955



KGCL28 Market

Market Square

c1955



KGCL30 upper George Street and George & Horn c1955



KGCL32 Gaily Mill c1955



KGCL33 Winchester Road c1955



KGCL34 Swan Street c1955



KGCL35 St. Mary's Church c1955



KGCL37 Crown Inn c1955




KGCL37 Crown Inn c1955



KGCL41 The Downs c1955



KGCL44 Swan Street c1955



KGCL45 St Mary's Church from N 1950s



KGCL46 George Street

c1955



KGCL57 View from The Downs c1955



KGCL59 View from The Downs

c1955



KGCL60 Heatheralls Estate Coppice Road c1955



KGCL64 View from The Downs c1955



KGCL65 George Street



KGCL66 Swan Hotel and Swan Street c1960



KGCL67 Market Place



KGCL68 The Crown Hotel



KGCL69 Market Square 1960



KGCL70



"The Village" (Town Mill Granary) KGCL71



KGCL72 North Street c1960



KGCL73 Market Place



KGCL74 View from The Downs c1960




KGCL75 Heatheralls Estate




KGCL77 St Mary's Church from S 1967



KGCL78 Market Place c1960



KGCL79F The Downs c1960



KGCL81 St Mary's Church 1960




KGCL82 Swan Street 1960



KGCL85 Bere (Bear) Hill



KGCL86 Swan Street c1960



Newbury Road KGCL87



KGCL94 George Street c1960



KGCL95

c1960



KGCL96 Market Place c1960



KGCL97 George Street

c1960



KGCL99 Swan Street c1960



KGCL103 Crown Hotel c1960



KGCL108 Ash Grove c1960



KGCL109 Greenacre c1960




KGCL110 Fire Station c1960




KGCL113 The Downs c1960



KGCL117 George Street c1960



KGCL119 Priors Mill, Mill Stream c1960




KGCL122 The Downs c1960



KGCL123F Newbury Road



KGCL124 The Granary Popes Hill -c1960




Newbury Road KGCL127



KGCL129F View across the Downs

c1960



KGCL130 Greetings from Kingsclere - c1965



KGCL131F The Square c1960




KGCL134

George Street

c1960



KGCL136 Interior St Marys c1960



KGCL165 "View from the Downs" i.e. The Dell




KGCL167 The Downs c1960



KGCL168 The Downs ("Crown Down")




KGCL169 The Church c1960



KGCL173 General View




KGCL174 Newbury Road



KGCL175 Crown Hotel c1965



KGCL176 The Square c1965



KGCL177 The Square c1968-9



KGCL178 George Street (Hopkins) 1965



KGCL179 George Street c1965




KGCL182 Basingstoke Road c1968




KGCL183 Fawconer Road c1968



KGCL184 Highams Close c1968



KGCL187 St Mary's Church (from SE)



KGCL189 St Mary's Church (from SE)



KGCL192 The River c1965



KGCL197 The Market Place c1965